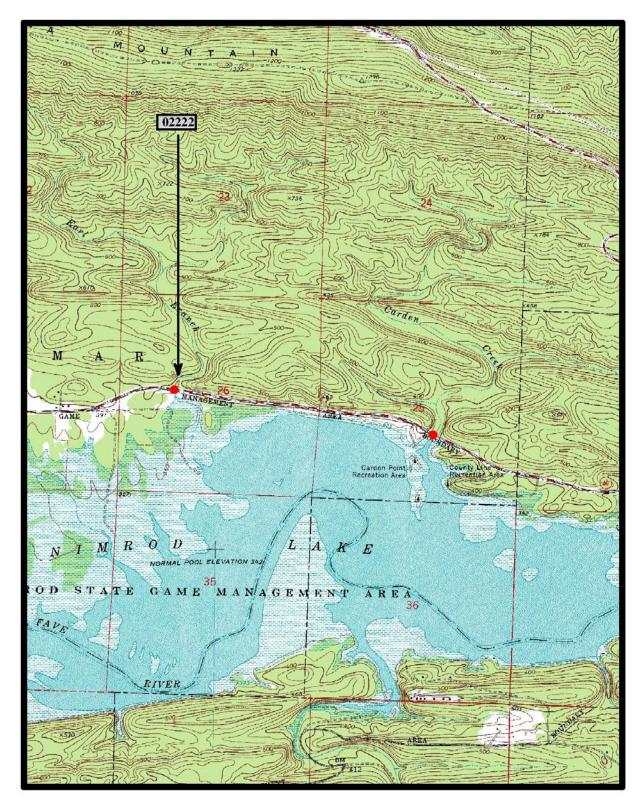


EVALUATION BRIDGE #02222
STATE HIGHWAY 60
PERRY COUNTY
CONCRETE ARCH – DECK, CLOSED SPAN
DATE OF CONSTRUCTION – 1949
BUILDER - UNKNOWN





### Evaluation Concrete Deck Arch Properties General Attributes Name Value ▶ Bridge\_Number 02222 111 Type HAER\_Number nil Yell county name District 8 Route SH 60 Section Date\_Built 1949 SHPO\_Number nil Log\_Mile 0.46 Name Earl Creek Bridge Concrete Arch - Deck, Closed Span Description Topographic\_Map Programmed No HB\_Inventory\_Date nil Earl Creek Water\_Crossing Demolished No In Service No Pool\_Reserve No Evaluation True Unique Attributes nil Spans 1 Main\_Span\_Length 36 Main\_Span\_Width 46 Vertical nil 50 Total\_Length True Photographed Field Condition boop Rehabed No Nom\_by\_SHPO Nο 362 ID1 Builder unknown Owner State Skewed Nο 0K Cancel



Hot Springs South 7..5 min. Quad

# **Notes**

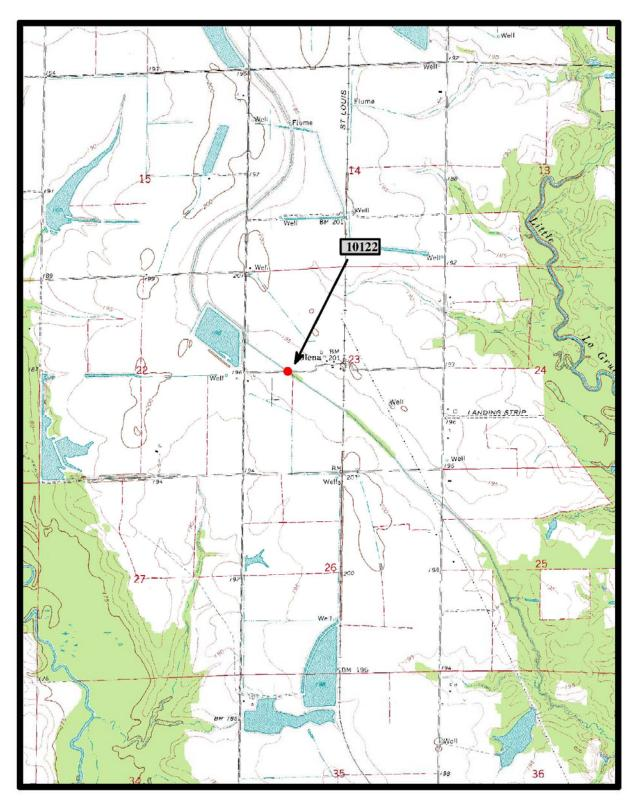


EVALUATION BRIDGE #10122
COUNTY ROAD 402
ARKANSAS COUNTY
CONCRETE ARCH – DECK, CLOSED SPAN
DATE OF CONSTRUCTION – 1936
BUILDER - UNKNOWN





Evaluation Concrete Deck Arch Properties	
General Attributes	
Name	Value 🔺
Bridge_Number	10122
Туре	111
HAER_Number	nil
county_name	Arkansas
District	2
Route	402
Section	l l
Date Built	1936
SHPO_Number	
Log Mile	0.23
Ø Name	Olena Road Bridge
Description	Concrete Arch - Deck, Closed Span
Topographic_Map	DeWitt SW
Programmed	No
HB_Inventory_Date	nil
Water_Crossing	Ditch
Demolished	No
In_Service	Yes
Pool_Reserve	No
Evaluation	True
Unique_Attributes	nil
Spans	1
Main_Span_Length	24
Main_Span_Width	14
Vertical	nil
Total_Length	25
Photographed	False
Field_Condition	fair
Rehabed	No
Nom_by_SHP0	No
<u>ID1</u>	248
Builder	unknown
Owner	County
Skewed	No ▼
	OK Cancel



DeWitt SW 7.5 min. Quad

# **Notes**



EVALUATION BRIDGE #13815

RED WAGON RED

HOT SPRING COUNTY

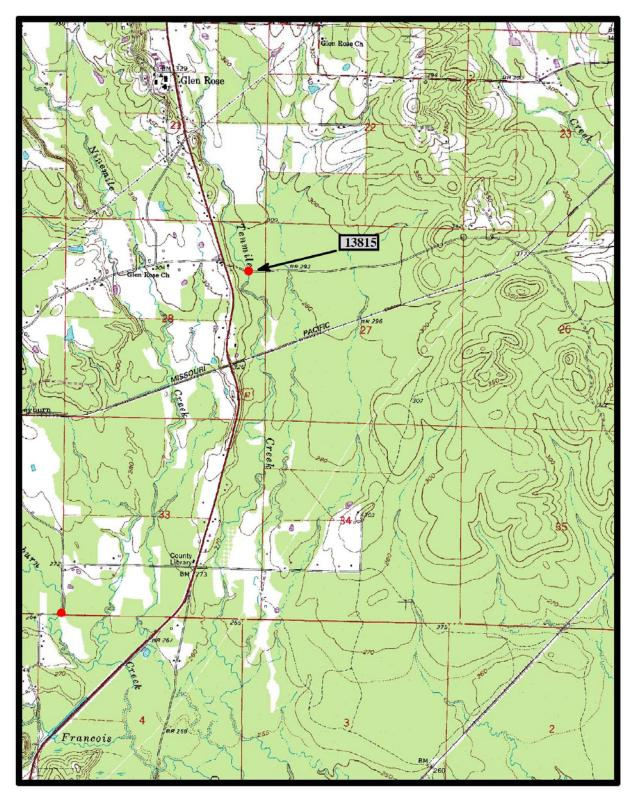
CONCRETE ARCH – DECK, CLOSED SPAN

DATE OF CONSTRUCTION – 1925

BUILDER - UNKNOWN



### Evaluation Concrete Deck Arch Properties General Attributes Value Name Bridge Number 13815 111 Type HAER\_Number nil Hot Springs county\_name District 72 (Red Wagon Rd.) Route Section Date Built 1935E SHPO\_Number nil Log\_Mile 0.11 Red Wagon Road Bridge Name Description Concrete Arch - Deck, Closed Span Topographic\_Map Traskwood Programmed No Text(50) HB Inventory Date Init Ten Mile Creek Water Crossing Demolished No. In Service Yes No Pool Reserve Evaluation True Unique\_Attributes nil 1 Spans Main\_Span\_Length 31 Main\_Span\_Width 11 nil Vertical Total Length 33 False Photographed Field Condition fair Rehabed No Nom by SHPO No 253 ID1 Builder unknown Owner County Skewed No. OK. Cancel



Traskwood 7.5 min. Quad

# **Notes**